

* THESE MINOR STREETS ARE CONCEPTUAL AND INTENDED ONLY TO ILLUSTRATE DESIRED CONNECTIVITY FOR NEW STREETS. ALTERNATIVE ALIGNMENTS MAY BE APPROVED BY THE DIRECTOR OF PUBLIC WORKS IF THEY PROVIDE EQUIVALENT CONNECTIVITY AND COMPLY WITH THE PROVISIONS OF SECTION 51P-887.115 (STREET STANDARDS) AND SECTION 51A-13.502 (NEW MINOR STREETS).

PERMEABLE

PARKING

STALLS

PAVEMENT IN

EXHIBIT 887C STREETS PLAN

REFERENCE THE VALLEY VIEW - GALLERIA AREA PLAN FOR GUIDANCE ON TREE PLANTING SPECIES.



ZONING BOUNDARY LINE

(AREAS ON THE

EAST OF THIS

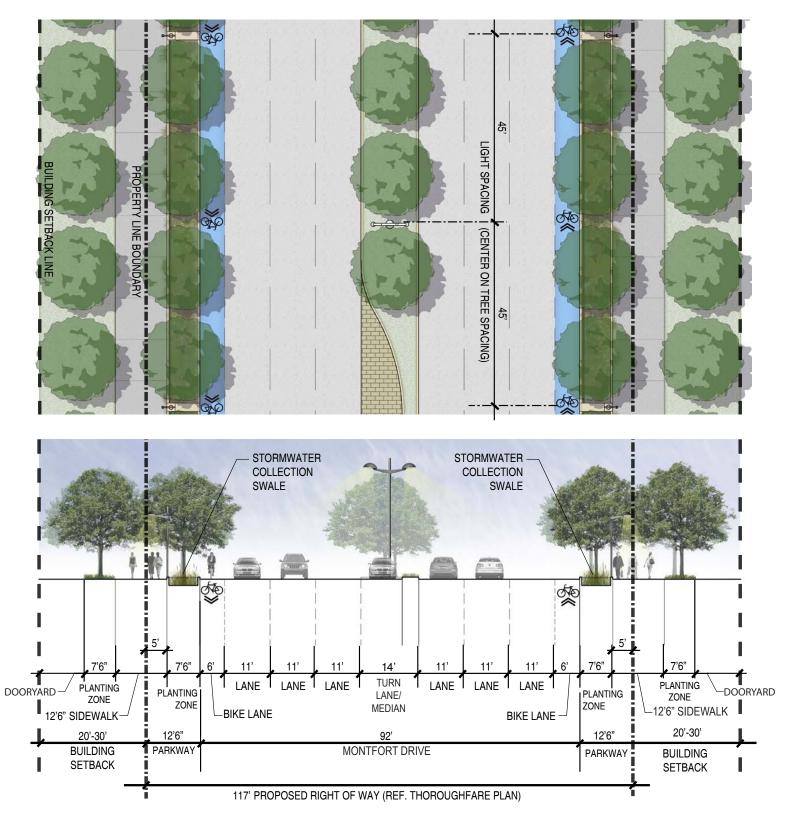
PERMEABLE

EXHIBIT 887C STREETS PLAN

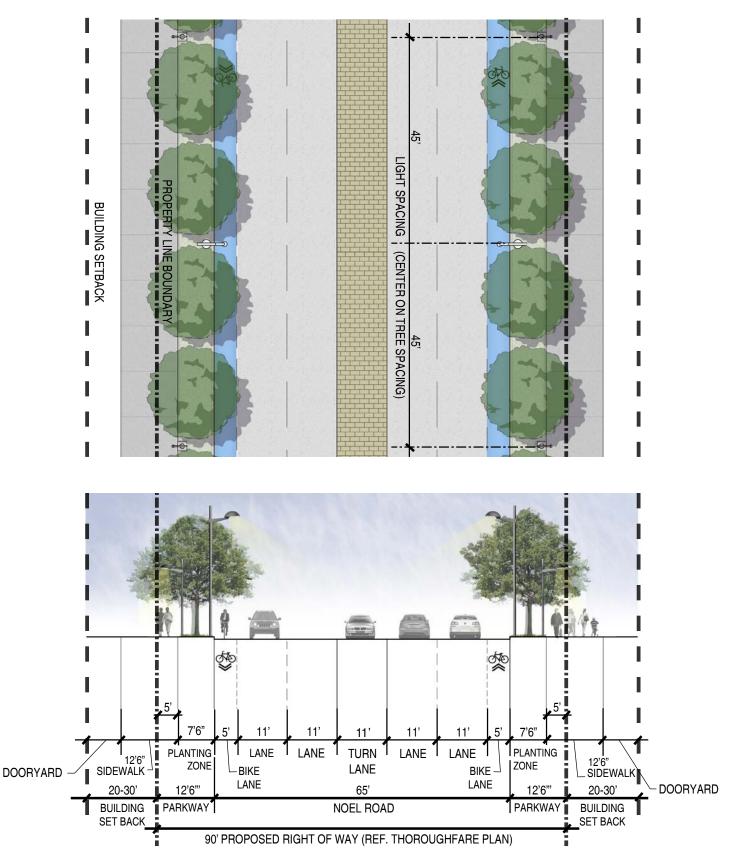
REFERENCE THE VALLEY VIEW - GALLERIA AREA PLAN FOR GUIDANCE ON TREE PLANTING SPECIES.

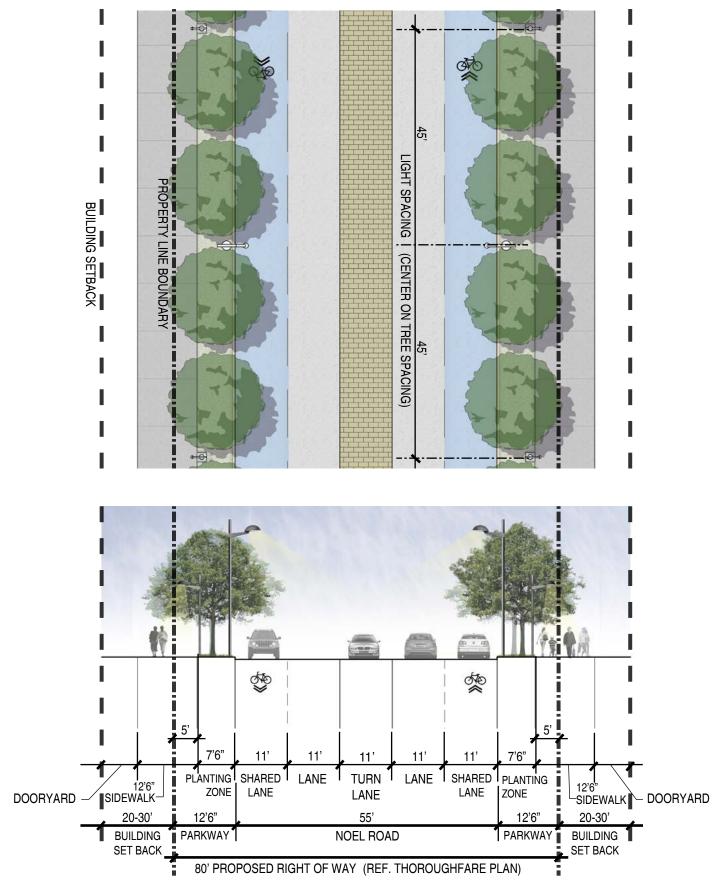


ZONING

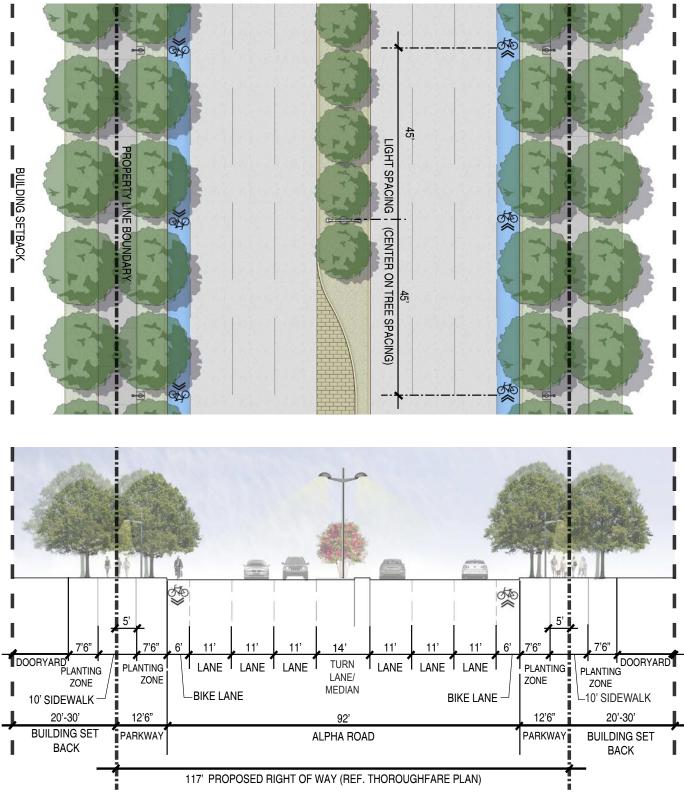


MONTFORT DRIVE

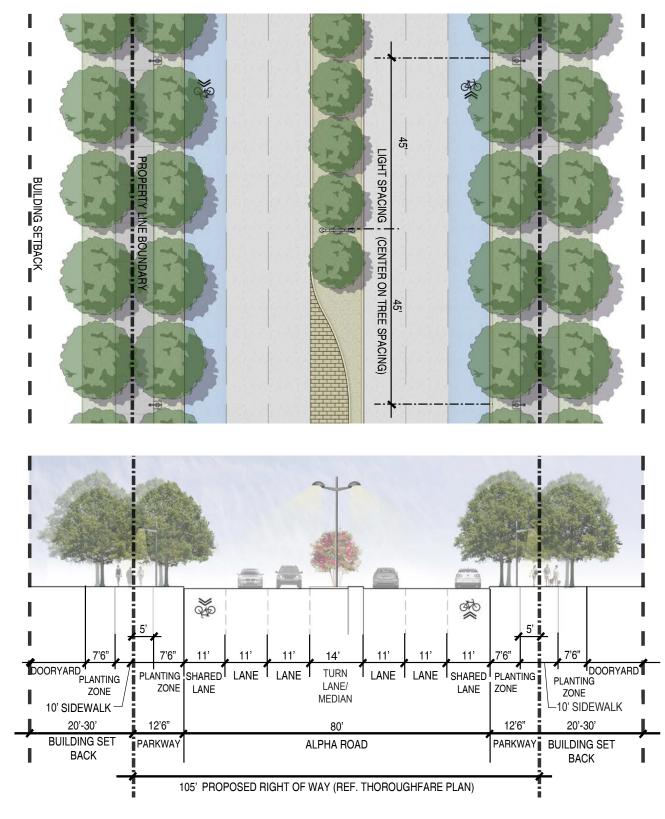




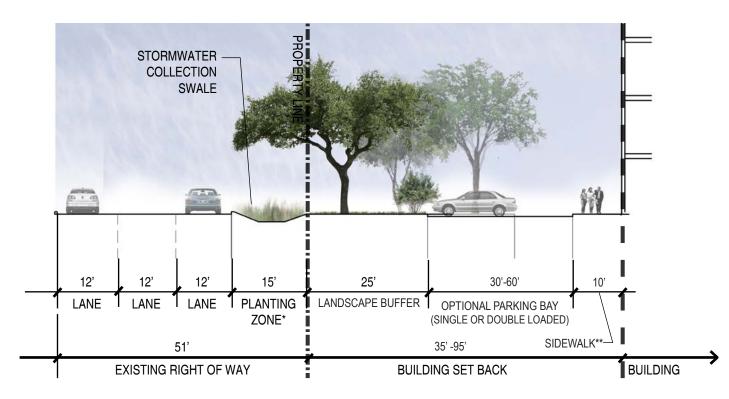
TYPICAL PLAN



REFERENCE THE VALLEY VIEW - GALLERIA AREA PLAN FOR GUIDANCE ON TREE PLANTING SPECIES.





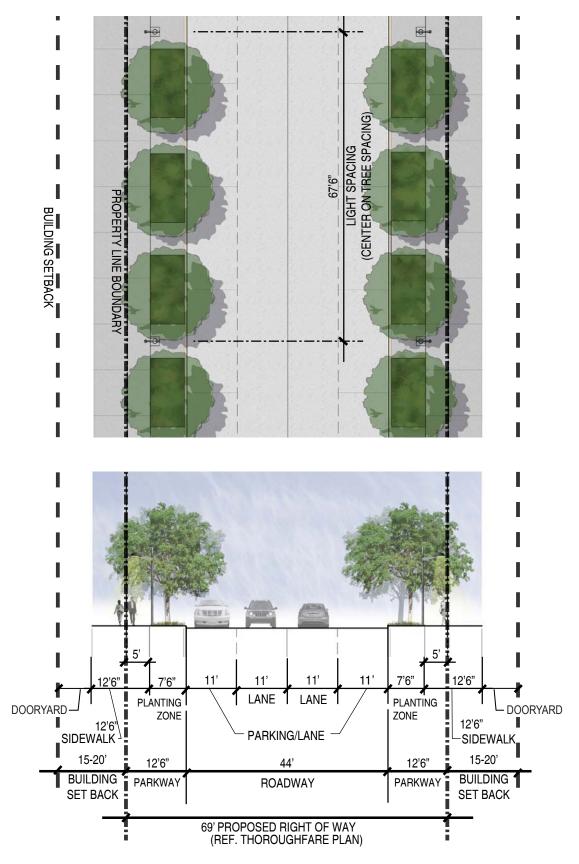


* REDUCE TO CONFORM WITH EXISTING R.O.W. AS NECESSARY

** SIDEWALK PLACEMENT FLEXIBLE WITHIN THE BUILDING SET BACK AREA

REFERENCE THE VALLEY VIEW - GALLERIA AREA PLAN FOR GUIDANCE ON TREE PLANTING SPECIES.

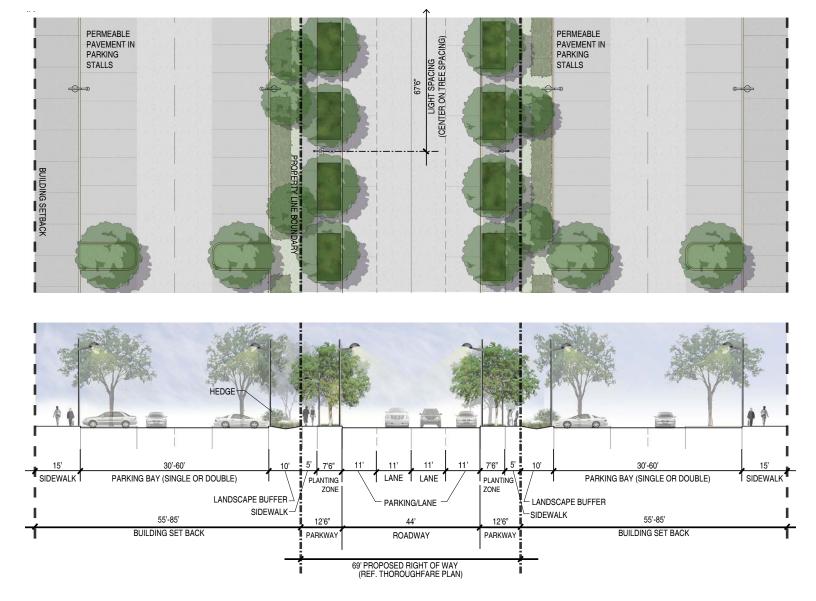
LBJ FRONTAGE ROAD



TYPE A : 4 LANE UNDIVIDED WITH PARKING ALLOWED DURING NON-PEAK HOURS TYPE B : 2 LANE WITH 2 LANE PARKING

REFERENCE THE VALLEY VIEW - GALLERIA AREA PLAN FOR GUIDANCE ON TREE PLANTING SPECIES.

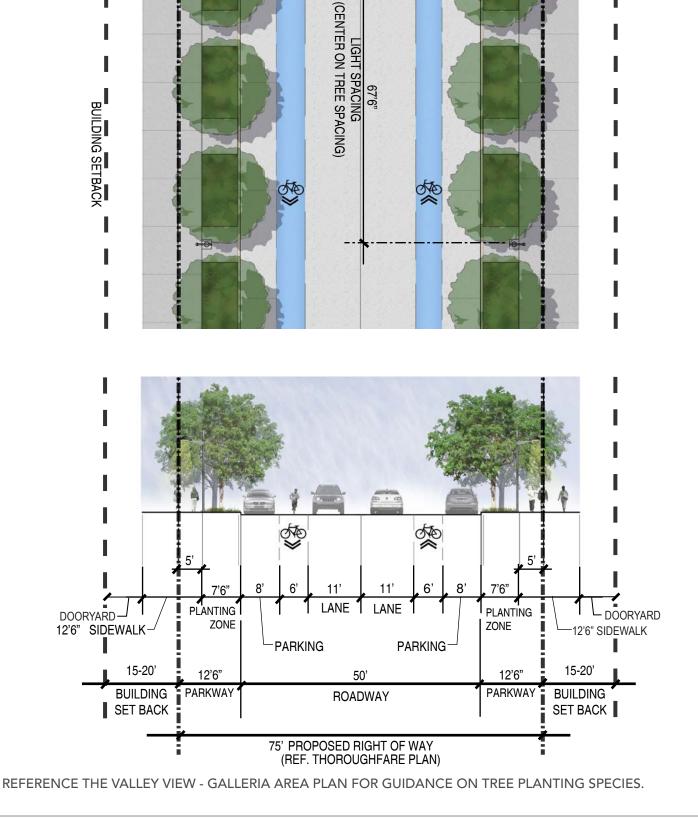
TYPICAL STREET TYPE A / B



ALTERNATIVE STREET TYPE B (WITHIN 700' OF THE PRESTON ROAD INTERSECTION)



EXHIBIT 887C STREETS PLAN



Sto.

Ste

